South Pomfret Village Scoping Study

Local Concerns Meeting

September 15th, 2022 7 PM







Project Team Introductions

- Jonathan Harrington, Municipal Project Manager
- Jenn Conley, PE, PTOE | VHB Project Manager
- Karen Sentoff | Technical Lead
- Rose O'Brien | Public Outreach



Agenda

Introductions Ø **Project Purpose** Review of Scope & Schedule Past Projects **Existing Conditions Overview Discussion of Opportunities & Constraints** ? General Questions and/or Comments

Next Steps

Draft Project Purpose

The purpose of the South Pomfret Village Scoping Study is to identify opportunities to improve connectivity throughout the Village center and evaluate design alternatives that will improve safety and mobility for nonmotorized users while maintaining the Village aesthetic.

Scope and Schedule

- Project Kickoff Meeting
- Base Mapping/Existing Conditions
- Resource Constraints & Permitting Assessment
- Local Concerns Meeting
- Develop Conceptual Alternatives
- Alternatives Presentation Meeting
- Draft Scoping Report
- Final Public Meeting
- Final Scoping Report

May 2022 In Progress In Progress Today September- November 2022 November 2022 December 2022 January 2023 February 2023

Study Area

- Intersection of Stage Road, Pomfret Road, and Library Street
- Project Boundaries:
 - Saskadena Six Ski Resort
 - Artistree Arts Community Center
 - 1806 Pomfret Road



Past Planning Studies and Projects



Pomfret Town Plan

Adopted August 17, 2016

The Pomfret Town Plan was prepared by the Pomfret Planning Commission with assistance from the Two Rivers-Ottauquechee Regional Commission; funded, in part, by a Municipal Planning Grant from the Vermont Agency of Commerce and Community Development. Pomfret Planning Commission

- Transportation Goals:
 - Promote and maintain a transportation system that is safe, efficient and complements the other goals and planning principles of this Plan.
 - Minimize transportation energy consumption.
 - Maintain the historic, scenic, and rural quality of roads and trails.

Some Transportation Objectives


- Ensure that future development does not endanger, and enhances, when possible, the public investment in the Town and regional transportation systems, including highway, bridges, public transit and trails.
- Promote modes of transportation other than simply single-occupancy vehicles.

Local Projects

Teago General Store

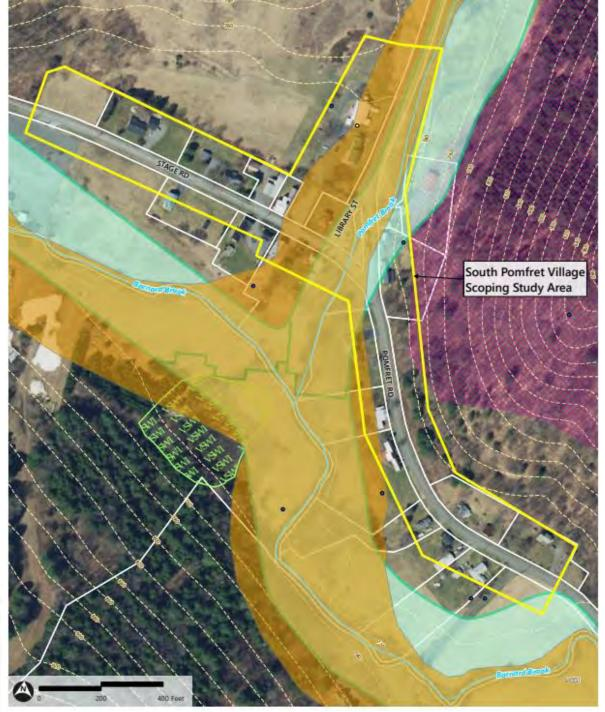
Artistree

Library Street at the intersection with Stage Road Improvements





Existing Conditions: Environmental



Scoping Study Area (VHB)

· Public Well (ANR)

Private Well (ANR)

VHD Stream (VCGI)

Flood Hazard Areas (FEMA)

Zone A (1-percent annual chance floodplains without elevations)

VSWI Wetland (ANR) River Corridor (ANR)

- Deer Wintering Area (ANR)
- Parcel Boundary (VCGI)
- County Boundary (VCGI)

Town Boundary (VCGI) 20 ft. Contours (VCGI)

Existing Conditions – Historical Resources

- Potential Historic Resources
 - There were 24 properties and two bridges surveyed throughout the study area to identify those eligible for listing in the National Register
 - There are 13 properties including bridge 9 recommended eligible for listing in the National Register
- Section 4(f) Resources
 - Abbott Memorial Library
- What to expect:
 - Review under Section 106 of the National Historic Preservation Act
 - Potential evaluation/determination under Section 4(f) of the Department of Transportation Act



Existing Conditions – Historical Resources





Existing Conditions – Archeological Resources

Potential Archeological Resources

 Three Areas of Potential Archeological Sensitivity



Existing Conditions: Crash Data

- Study Area Crash Data (2016-2021)
 - 3 Total Crashes in Study Area
 - 2 single vehicle crashes
 - 1 head on collision
 - 0 Injuries or Fatalities



Existing Conditions – Traffic Volumes

- Stage Road between Library/ Pomfret Road
 - AADT: 715 vehicles (2015)
- Library Road just North of Stage Road
 - AADT: 239 vehicles (2015)
- Significant increases since that time associated with Artistree and Teago, but still low volume



Bridge Condition

- In a study by DuBois & King it was determined that both bridges are hydraulically unsound.
 - Pomfret Road Bridge (Bridge 9)
 - Eligible for historic recognition
 - Constructed in 1926
 - Stage Road Bridge (Bridge 5)
 - Constructed in 1939
- Current scoping is reviewing and re-evaluating the implications





Existing Conditions – Bicycle & Pedestrian Infrastructure



Only marked pedestrian crossing in South Pomfret

Study Area



Public Input

Intersection of Pomfret Road, Stage Road and Library Street



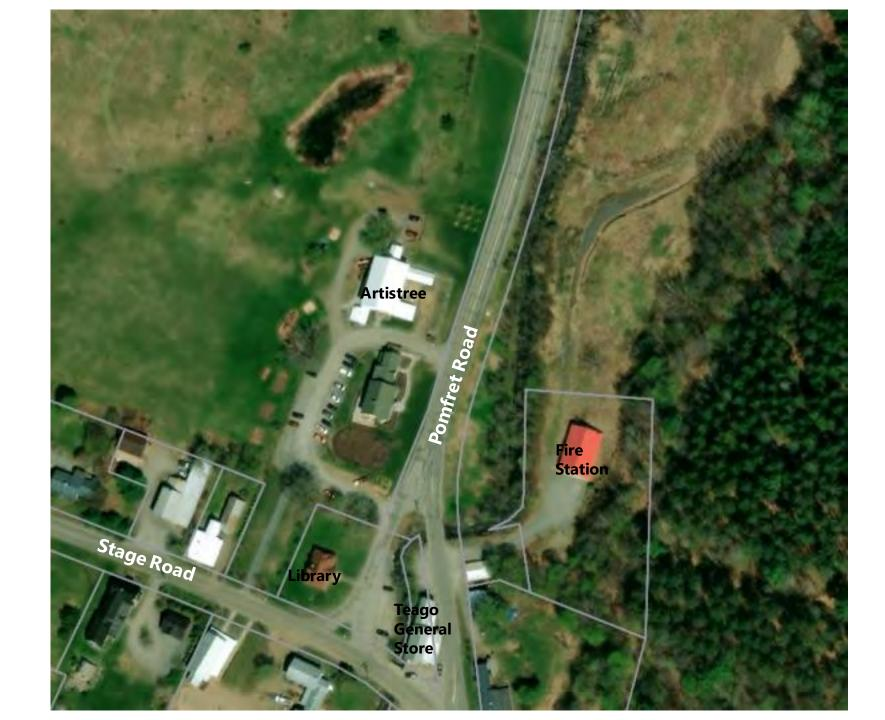
Pomfret Road (South)



Stage Road



Pomfret Road (North)







Questions? Comments?







Stay Connected!



Jenn Conley, Project Manager <u>jconley@vhb.com</u> 802.497.6191